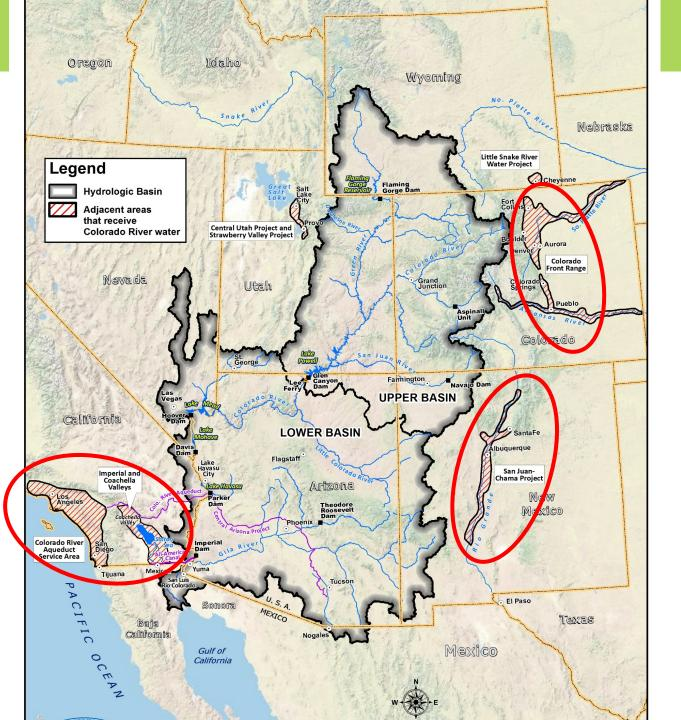
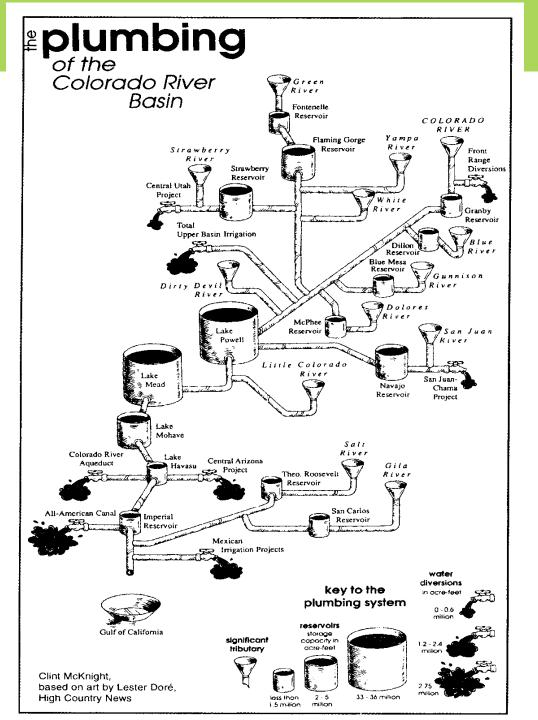


### Upper Colorado River Basin Idaho Oregon Lower Colorado River Basin UNITED STATES Wyoming Nebraska Salt Lake City Denver Nevada Utah Colorado Kansas Lake Powell California Lake Mead Lees Ferry Las Vegas 6 Hoover Dam Arizona New Mexico O Los Angeles Phoenix 0 San Diego Texas MEXICO

#### COLORADO RIVER BASIN

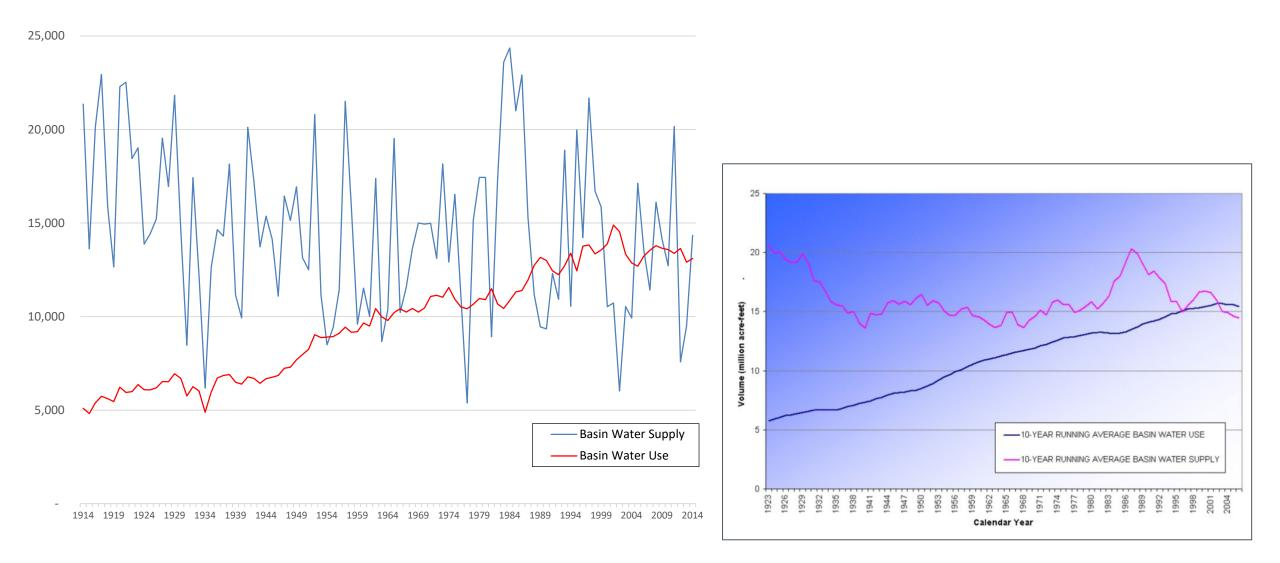
Copyright Stratfor 2013 www.stratfor.com



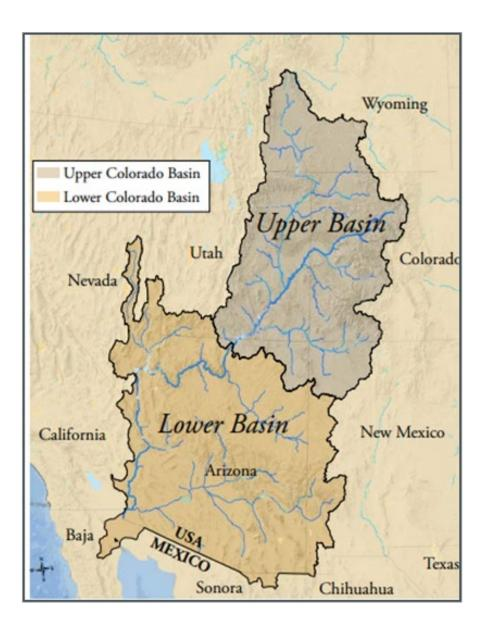


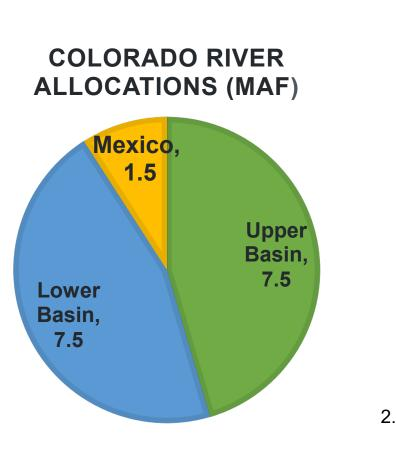


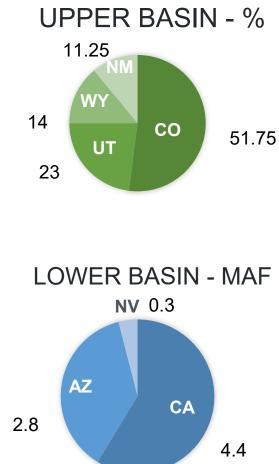
### Growing Competition for Colorado River Water Resources







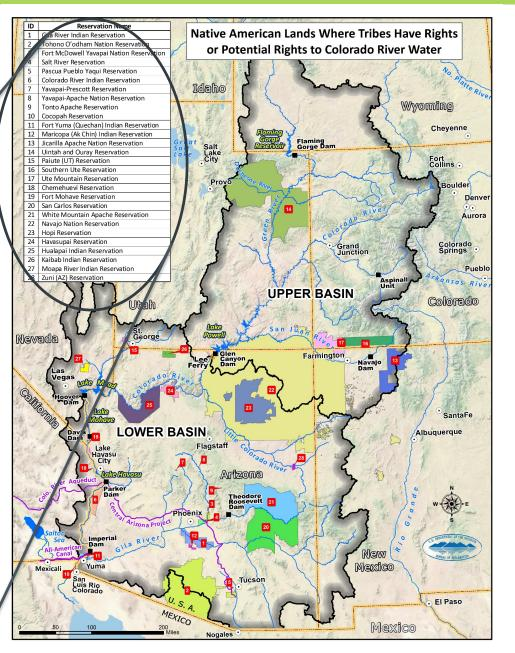






# **Colorado River Basin Tribal Reservations**

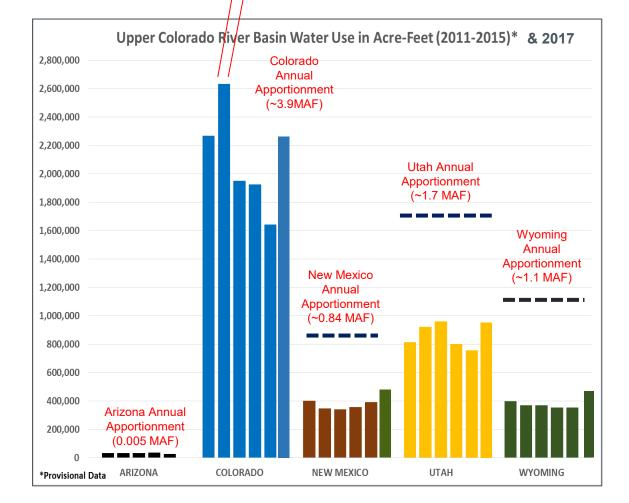
ID	Name	ID	Name
1	Gila River Indian Res.	15	Paiute (UT) Res.
2	Tohono O'odham Nation Res.	16	Southern Ute Res.
3	Fort McDowell Yavapai Nation Res.	17	Ute Mountain Res.
4	Salt River Res.	18	Chemehuevi Res.
5	Pascua Pueblo Yaqui Res.	19	Fort Mohave Res.
6	Colorado River Indian Res.	20	San Carlos Res.
7	Yavapai-Prescott Res.	21	White Mountain Apache Res.
8	Yavapai-Apache Nation Res.	22	Navajo Nation Res.
9	Tonto Apache Res.	23	Hopi Res.
10	Cocopah Res.	24	Havasupai Res.
11	Fort Yuma (Quechan) Indian Res.	25	Hualapai Indian Res.
12	Maricopa (Ak Chin) Indian Res.	26	Kaibab Indian Res.
13	Jicarilla Apache Nation Res.	27	Moapa River Indian Res.
14	Uintah and Ouray Res.	28	Zuni (AZ) Res.

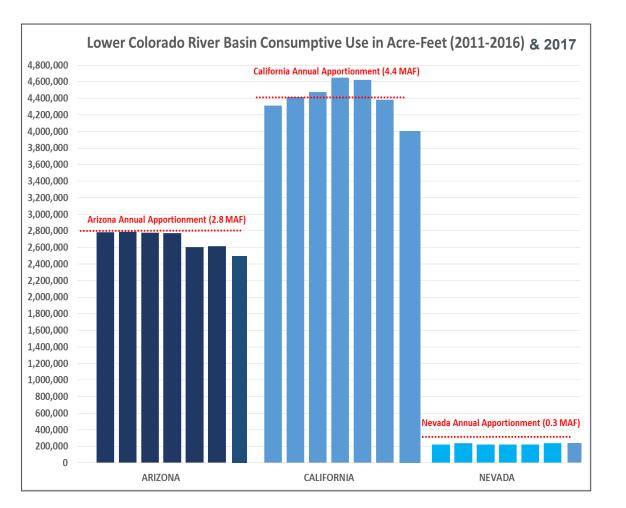




# Consumptive Water Use by State, 2011 - 2017

(Upper Basin allocations by percentage, volumes below based on availability of full 7.5 maf)







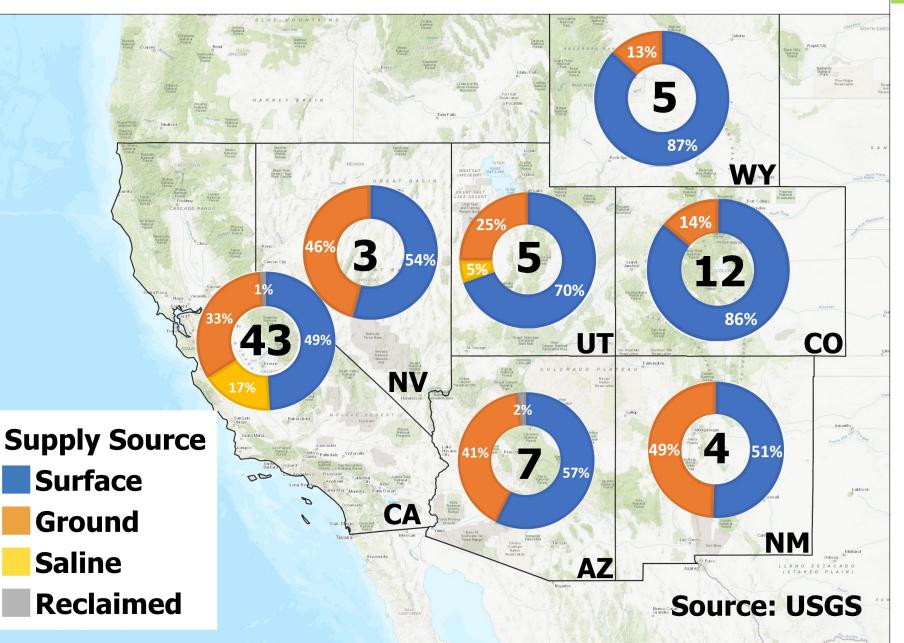
## **Colorado River Basin States, Water Supplies**

Percentage Co River (approximate)

> AZ – 40% CA – 10%

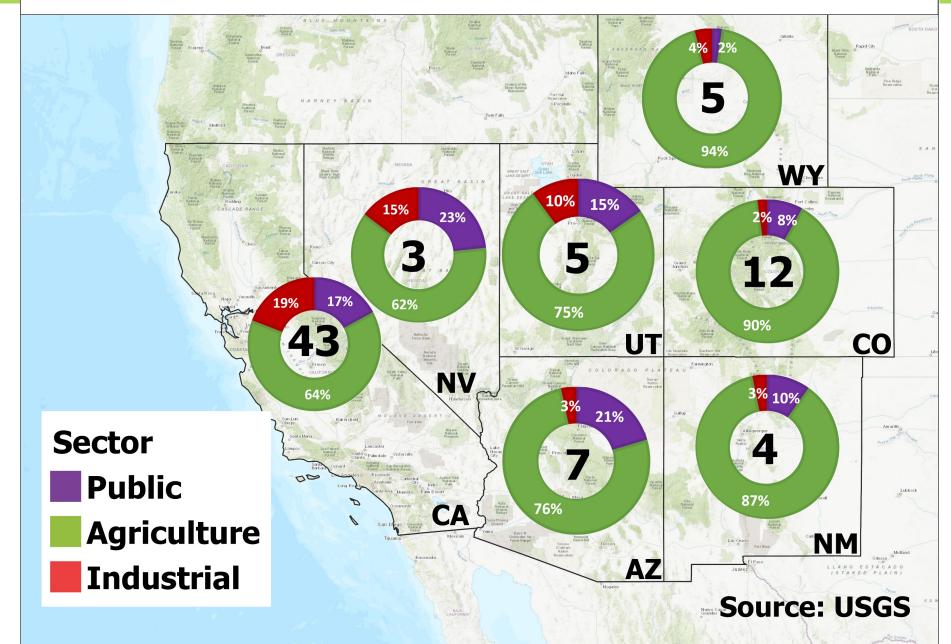
> NV – 15%

CO – 15%





## **Colorado River Basin States, Water Demand**

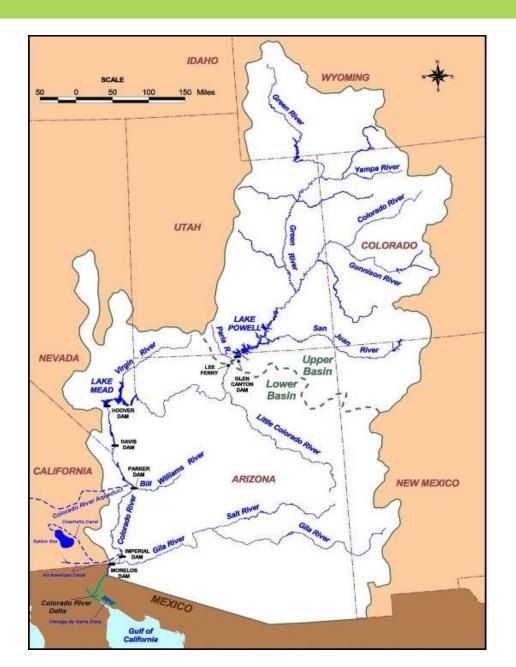




## Colorado River Governed by the "Law of the River"

- 1922 Colorado River Compact
- 1928 Boulder Canyon Project Act
- 1944 US/Mexico Treaty
- 1948 Upper Basin Compact
- 1963 Arizona v California Decrees
- 1968 CO River Basin Project Act

In addition to other federal & state laws, regulations, international agreements, court decisions, and contracts.





# Cook's Southwest Drought Index

